


Actionable Information from Dynamic GIS

By Juergen Dold, President Hexagon Geosystems





The world is changing rapidely



•	Population today	7B
	in 40 years	10B

•	Population in cities today	50%
	in 15 years	60%

•	Global middle class today	0.6B
	in 10 years	1.5B



Resources

More infrastructure & resources in a more complicated world

Infrastructure







Global Warming





















Fast changing world needs actionable information



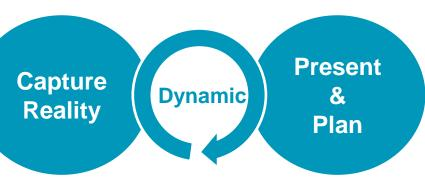








Actionable Information















About us in brief

- 3.2B USD in sales
- 12% in research and development
- 12'000 employees
- 43 countries & local management
- 200 years of history in the company













Hexagon companies are capturing & managing reality ...









... and enable communication between institutions



INTERGRAPH

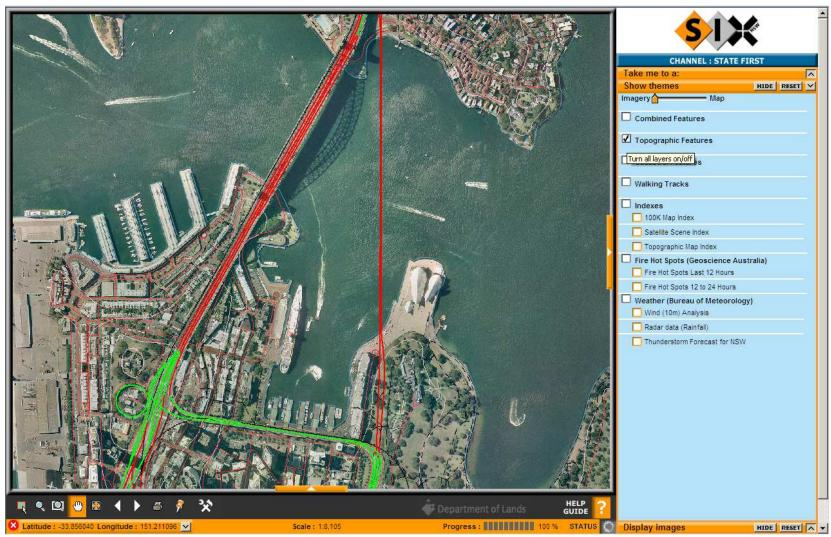
Geospatiallypowered solutions
for security,
government &
infrastructure
organizations
around the world








Geospatial Data to be shared across agencies and industry





From 2D towards 3D

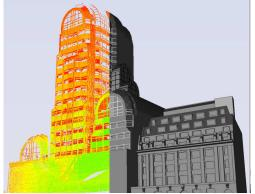




Fusion of 3D data











The need for actional information ... also for farmers








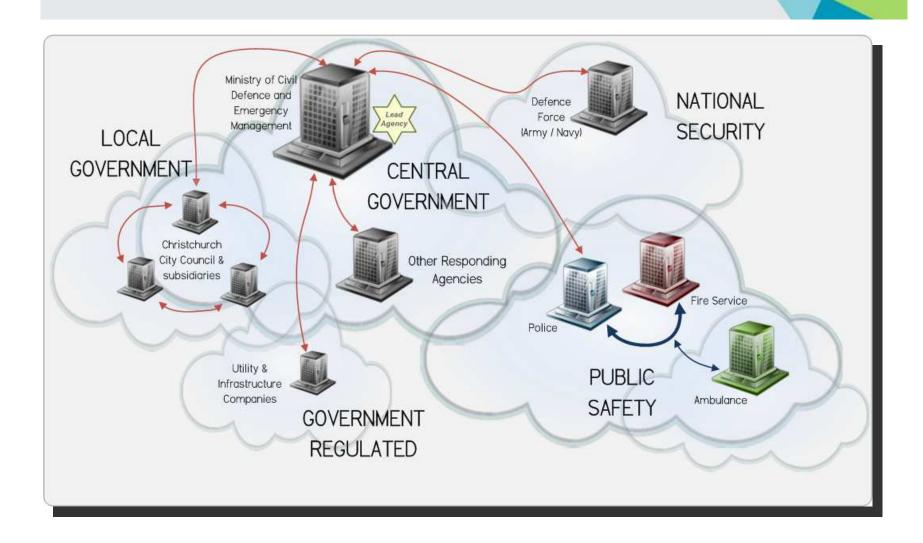


Christchurch, New Zealand





New Zealand Emergency Response Overview



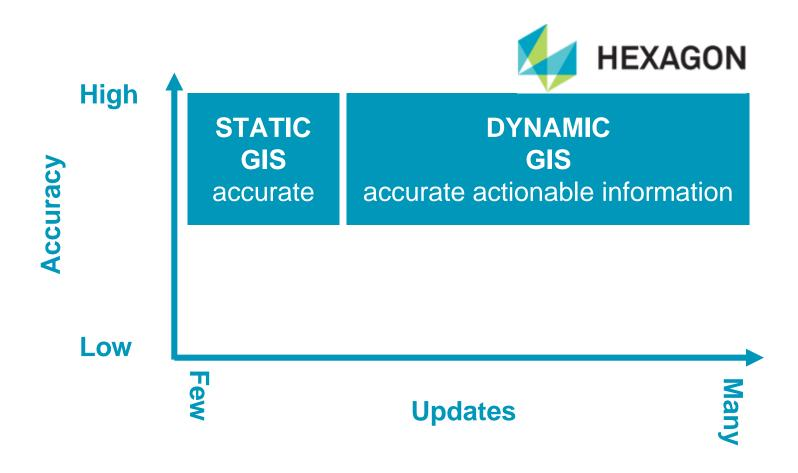


Intergraph's Emergency Management & Dispatch Solutions





Trend 2010 to 2020





Hexagons view on GIS

Critical components:

- Integration of sensors and GIS from 2D to 3D
- Consequently update the relevant parts of GIS data
- Consequently share multiple sources (agencies/industry)
- Real time positioning of critical objects

•Towards Actionable Information & Dynamic GIS!





Thank You!